









Ontario, Oregon Airport (ONO)

Airport Master Plan Update Technical Advisory Committee Meeting #4

December 5, 2022

City Council Meeting

December 13, 2022









OTHER J-U-B COMPANIES

AGENDA



PROJECT WEBSITE



Welcome to the Ontario, Oregon Airport Master Plan Update.

Over the coming months the Airport will evaluate the overall facilities and surrounding environment of the airport and seek input for future plans. The project is particularly focused on the land located west of the runway where the golf course used to be. The City and the Airport want to use the available space to provide benefit to the community and additional revenues for the Airport. Your input is appreciated. Information about he project, the process, and the documents created will be updated on this page as the City moves through the Master Planning effort.

Master Plan Documents

Chapter 1 - Introduction

Chapter 2 - Inventory

Chapter 3 - Forecast

Chapter 4 - Facilities Requirements

Chapter 5 - Alternatives

Chapter 6 - Project Implementation

Chapter 7 - ALP

Draft ALP Sheet 2

Planning Links

Master Plan Future Use Survey

TAC Meeting 1

TAC Meeting 2

TAC Meeting 2 Notes

TAC Meeting 3

TAC Meeting 3 Notes

Contact Information

If you have comments, ideas, or questions concerning the future of the Ontario Airport, please contact the project representative or the airport managaer

Justin Zysk - Airport Manager

Call: 541-709-7651

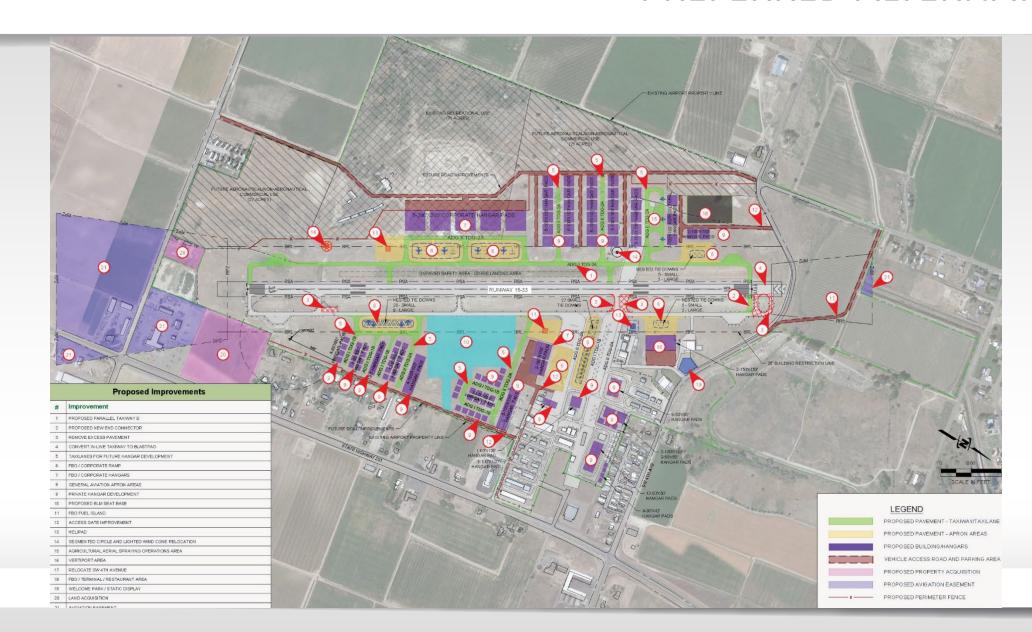
Email: Click Here

Dan Cummings - Project Representative

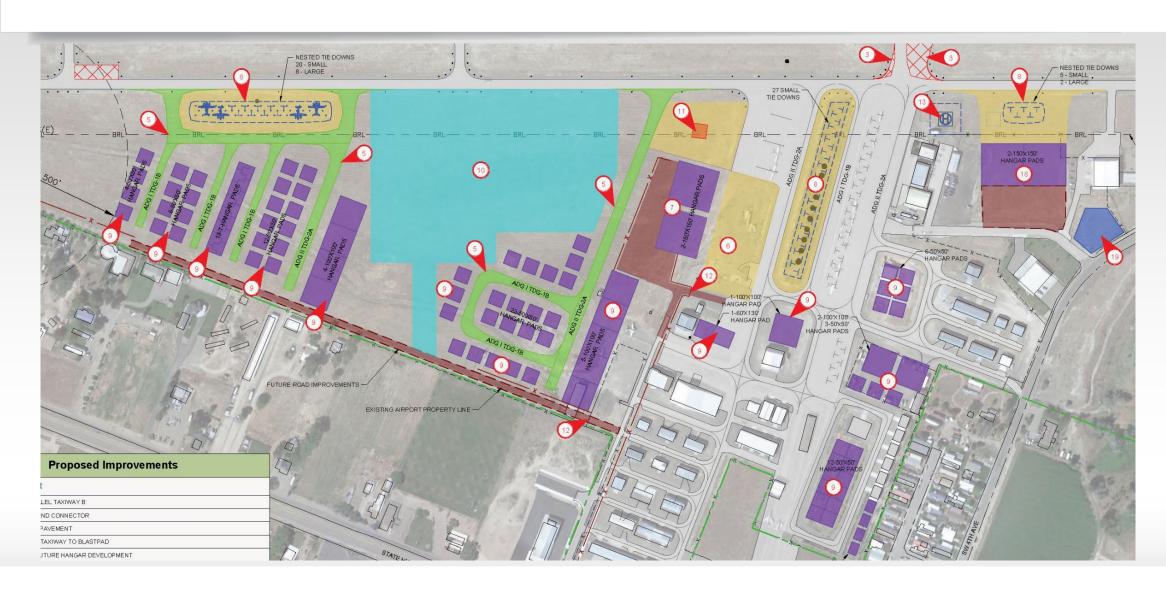
Call: 541-881-3222

Email: Click Here

PREFERRED ALTERNATIVE



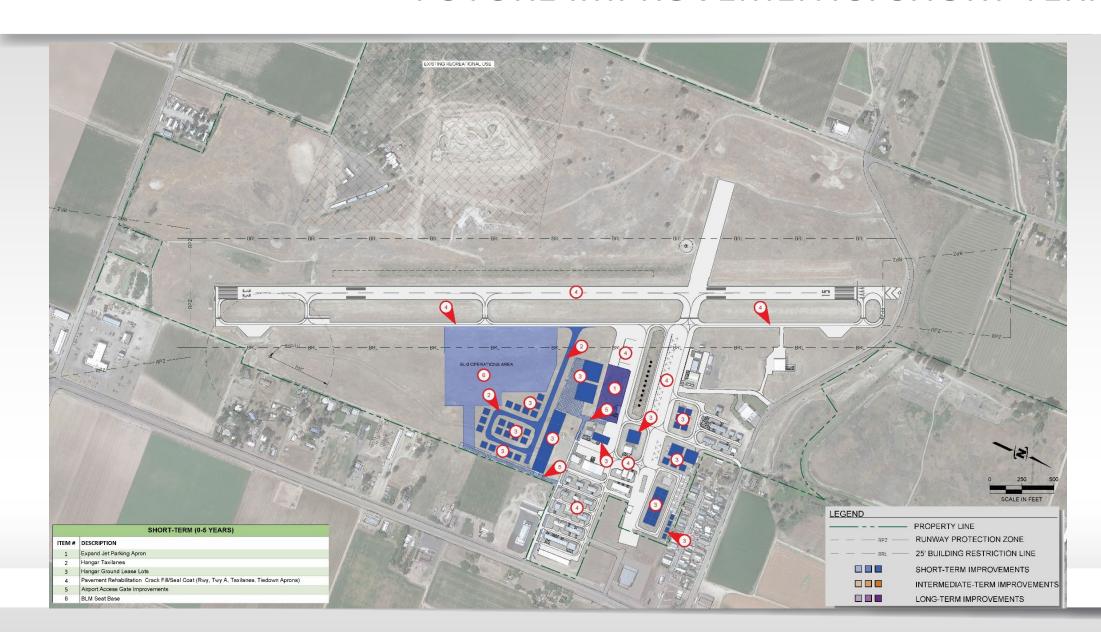
EAST LANDSIDE DEVELOPMENT



WEST LANDSIDE DEVELOPMENT



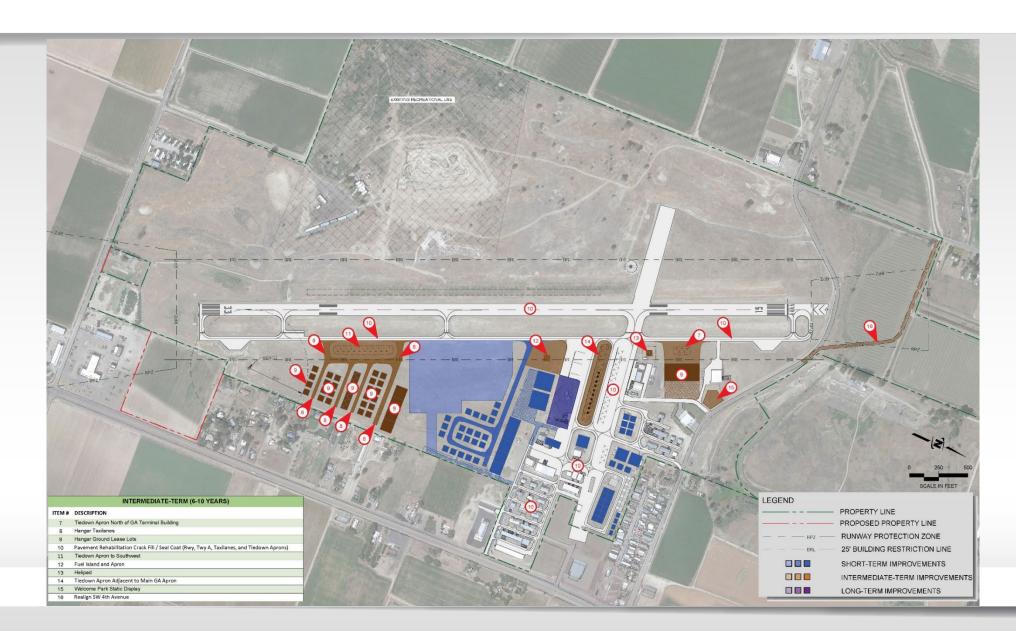
FUTURE IMPROVEMENTS: SHORT TERM



CAPITAL IMPROVEMENT PLAN: SHORT TERM

No	Description	Total Cost	Funding			
No.			FAA (90%)	State (9%)	Local (1%)	
1	Expand Jet Parking Apron	\$889,624	\$800,661	\$80,066	\$8,897	
2	Hangar Taxilanes	\$1,382,726	\$1,244,453	\$124,445	\$13,828	
3	Hangar Ground Lease Lots	\$0	\$0	\$0	\$0	
1	Pavement Rehabilitation Crack Fill/Seal Coat					
7	(Rwy, Twy A, Taxilanes, and Tiedown Aprons	\$541,864	\$487,677	\$48,767	\$5,420	
5	Airport Access Gate Improvements	\$294,624	\$265,161	\$26,516	\$2,947	
6	BLM SEAT Base	\$0	<u>\$</u> 0	\$0	\$0	
	Short-Term Improvements Cost Total	\$3,108,838	\$2,797,952	\$279,794	\$31,092	


FUTURE IMPROVEMENTS: INTERMEDIATE TERM



CONCEPT













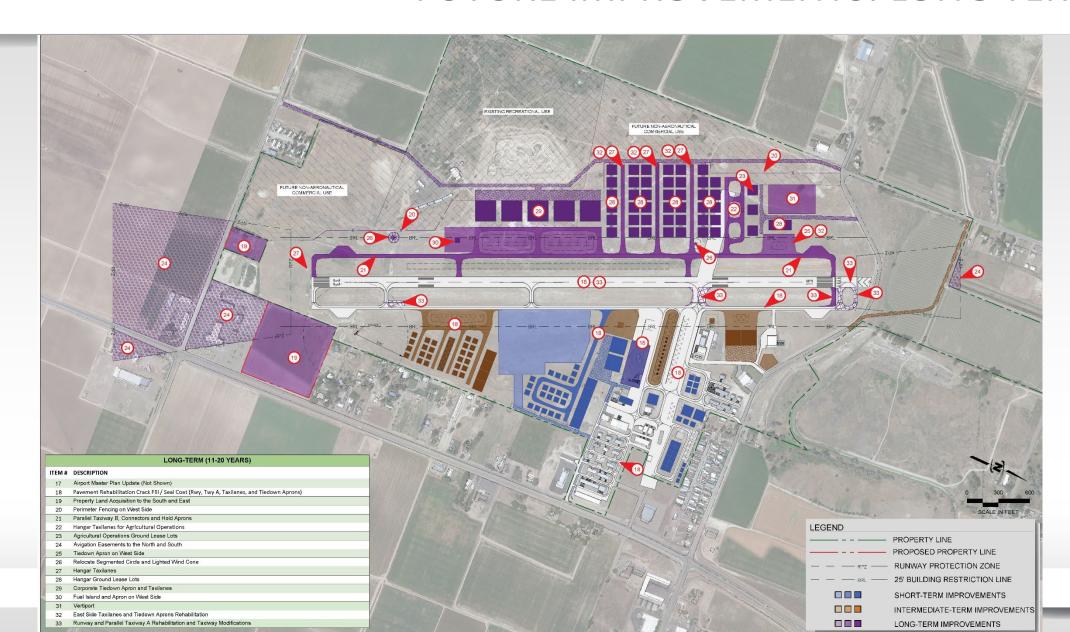




CAPITAL IMPROVEMENT PLAN: INTERMEDIATE TERM

No.	Description	Total Cost	Funding		
			FAA (90%)	State (9%)	Local (1%)
7	Tiedown Apron North of GA Terminal Building	\$1,086,255	\$977,629	\$97,762	\$10,864
8	Hangar Taxilanes	\$1,185,842	\$1,067,257	\$106,725	\$11,860
9	Hangar Ground Lease Lots	\$0	\$0	\$0	\$0
10	Pavement Rehabilitation Crack Fill/Seal Coat (Rwy, Twy A, Taxilanes, and Tiedown Aprons)	\$588,696	\$529,826	\$52,982	\$5,888
11	Tiedown Apron to Southwest	\$1,316,463	\$1,184,816	\$118,481	\$13,166
12	Fuel Island and Apron	\$2,246,345	\$2,021,710	\$202,171	\$22,464
13	Helipads	\$225,045	\$202,540	\$20,254	\$2,251
14	Tiedown Apron Adjacent to Main GA Apron	\$1,493,872	\$1,344,484	\$134 <i>,</i> 448	\$14,940
15	Welcome Park Static Display	\$120,000	\$108,000	\$10,800	\$1,200
16	Realign SW 4th Avenue	\$2,947,701	\$2,652,930	\$265,293	\$29,478
	Intermediate-Term Improvements Cost Total	\$11,210,218	\$10,089,192	\$1,008,916	\$112,110

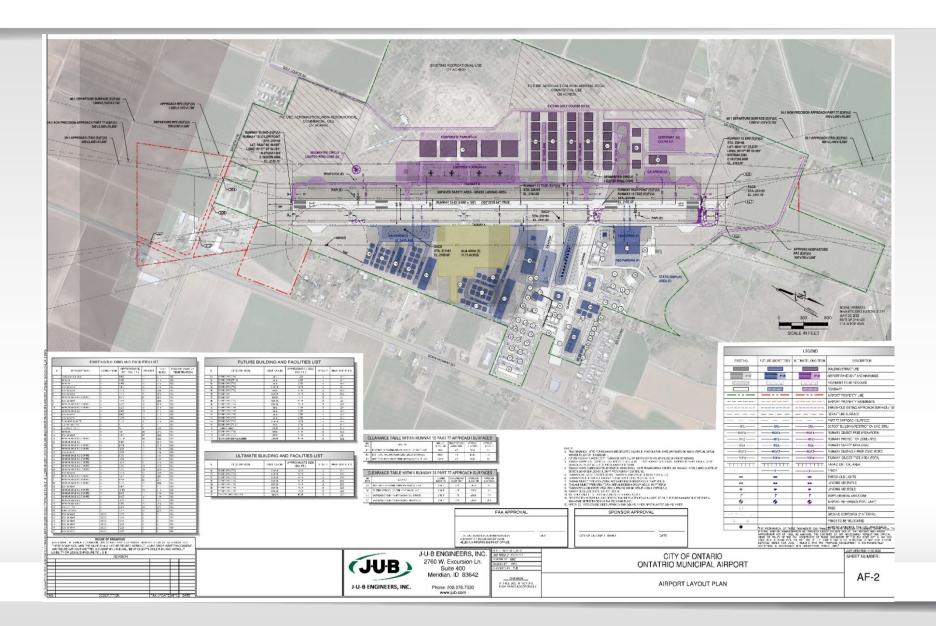
FUTURE IMPROVEMENTS: LONG TERM



CAPITAL IMPROVEMENT PLAN: LONG TERM

N	Description	Total Cost	Funding			
No.			FAA (90%)	State (9%)	Local (1%)	
17	Airport Master Plan Update	\$407,500	\$366,750	\$36,675	\$4,075	
18	Pavement Rehabilitation Crack Fill/Seal Coat (Rwy,		4-0-0-0	4-0-0-	40.000	
	Twy A, Taxilanes, and Tiedown Aprons	\$628,729				
19	Property Land Acquisition to the South and East	\$929,600			\$9,296	
20	Perimeter Fencing on West Side	\$397,605	\$357,844	\$35,784	\$3,977	
21	Parallel Taxiway B, Connectors and Hold Aprons	\$4,352,897	\$3,917,606	\$391,760	\$43,531	
22	Hangar Taxilanes for Agricultural Operations	\$1,399,955	\$1,259,959	\$125,995	\$14,001	
23	Agricultural Operations Ground Lease Lots	\$0	\$0	\$0	\$0	
24	Avigation Easements to the North and South	\$203,950	\$183,555	\$18,355	\$2,040	
25	Tiedown Apron on West Side	\$1,136,786	\$1,023,107	\$102,310	\$11,369	
26	Relocate Segmented Circle and Lighted Wind Cone	\$146,125			\$1,462	
27	Hangar Taxilanes	\$1,190,071	\$1,071,063	\$107,106	\$11,902	
28	Hangar Ground Lease Lots	\$0	\$0	\$0	\$0	
29	Corporate Tiedown Aprons and Taxilanes	\$6,863,995	\$6,177,595	\$617,759	\$68,641	
30	Fuel Island and Apron on West Side	\$2,412,321	\$2,171,088	\$217,108	\$24,125	
31	Vertiport	\$196,667	\$177,000	\$17,700	\$1,967	
32	Rehabilitate Taxilanes and Tiedown Aprons on East Side	\$346,680	\$312,012	\$31,201	\$3,467	
33	Rehabilitate Runway and Taxiway A, Construct Parallel Taxiway A Connector on Runway 15 End, Convert In-Line Taxiway to Blast Pad on Runway 15					
	End, and Remove Excess Pavement	\$661,311	\$595,180	\$59,518	\$6,613	
	Long-Term Improvements Cost Total	\$21,274,191	\$19,146,767	\$1,914,671	\$212,753	

DRAFT ALP



NEXT STEPS



THANK YOU!







OTHER J-U-B COMPANIES